Coverage in Wireless Ad Hoc Sensor Networks

Xiang-Yang Li, *Member*, *IEEE*, Peng-Jun Wan, *Member*, *IEEE*, and Ophir Frieder, *Fellow*, *IEEE*

Abstract—Sensor networks pose a number of challenging conceptual and optimization problems such as location, deployment, and tracking [1]. One of the fundamental problems in sensor networks is the calculation of the coverage. In [1], it is assumed that the sensor has the uniform sensing ability. We provide efficient distributed algorithms to optimally solve the best-coverage problem raised in [1]. In addition, we consider a more general sensing model: The sensing ability diminishes as the distance increases. As energy conservation is a major concern in wireless (or sensor) networks, we also consider how to find an optimum best-coverage-path with the least energy consumption and how to find an optimum best-coverage-path that travels a small distance. In addition, we justify the correctness of the method proposed in [1] that uses the Delaunay triangulation to solve the best coverage problem and show that the search space of the best coverage problem can be confined to the relative neighborhood graph, which can be constructed locally.

Index Terms—Coverage, wireless networks, sensors, computational geometry, distributed algorithms.

1 Introduction

C ENSOR networks pose a number of challenging concep-Otual and optimization problems such as location, deployment, and tracking [1]. Meguerdichian et al. [1] addressed one of the fundamental problems, namely, coverage, which in general answers the questions about the quality of service that can be provided by a particular sensor network. They gave polynomial time centralized algorithms to solve the questions optimally. However, their algorithms rely heavily on some geometrical structures such as the Delaunay triangulation and the Voronoi diagram which cannot be constructed locally or even efficiently in a distributed manner. Typically, we say that a distributed algorithm is communication efficient if its total communication cost is linear in the number of nodes. In addition, the correctness of using these two geometry structures is not presented in their paper.

In a wireless ad hoc network (or sensor network), each wireless node has a maximum transmission power so that it can send signals to all nodes within its transmission range. If a node v is not within the transmission range of the sender u, nodes u and v communicate through multihop wireless links by using intermediate nodes to relay the message. Each node in the wireless network also acts as a router, forwarding data packets for other nodes. We assume that each static wireless node knows its position information through a low-power Global Position System (GPS) receiver. If GPS is not available, the distance between neighboring nodes can be estimated on the basis of incoming signal strengths. Relative coordinates of neighboring nodes can be obtained by exchanging such information between neighbors [2]. For simplicity, we also assume that all wireless nodes have the same maximum transmission range and we normalize it to one unit. We

Manuscript received 27 Sept. 2001; revised 14 Oct. 2002; accepted 30 Oct. 2002.

For information on obtaining reprints of this article, please send e-mail to: tc@computer.org, and reference IEEECS Log Number 117656.

assume that all wireless nodes have distinctive identities. Consequently, all wireless nodes S together define a unit disk graph UDG(S), which has an edge uv if and only if the Euclidean distance between u and v is less than one unit.

We call all nodes within a constant k hops of a node u in the unit disk graph UDG(S) the k-local nodes of u, denoted by $N_k(u)$. Usually, here the constant k is 1 or 2, which will be omitted if it is clear from the context. By broadcasting, each node u can gather the location information of all nodes within the transmission range of u. The total communication cost to do so is obviously O(n) when omnidirectional antennas are used.

In wireless networks, distributed algorithms often have advantages over centralized algorithms in reducing communication cost. Notice, energy conservation is one of the critical issues in designing wireless networks. Thus, efficient distributed algorithms are always demanded in solving many challenging questions in wireless networks. The geometrical nature of the multihop wireless networks allows a promising idea: localized algorithms. A distributed algorithm is a localized algorithm if it uses only the information of all local nodes plus the information of a constant number of additional nodes. A graph G can be constructed locally in the ad hoc wireless environment if each wireless node u can compute the edges of G incident on u by using only the location information of all local nodes.

Given a wireless sensor network, we are interested in designing a localized algorithm that finds a path connecting a point s and a point t which maximizes the smallest observability of all points on the path. It is called the *best coverage problem* [1]. Meguerdichian et al. [1] presented a centralized method using the Delaunay triangulation to solve the best coverage problem. Several related problems were also studied recently. The *minimum exposure problem* [3] is to find a path connecting two points in the domain that minimizes the integral observability over the time traveled from the source point to the destination point, while the *worst coverage problem* [1] is to find the path that maximizes the distance of the path to all sensor nodes.

The authors are with the Department of Computer Science, Illinois Institute of Technology, 10 W. 31st Street, Chicago, IL 60616.
 E-mail: {xli, wan, ophir}@cs.iit.edu.

Meguerdichian et al. [1] presented a centralized method using the Voronoi diagram to solve the worst coverage problem. The minimum exposure problem was studied in [3]. We concentrate on the best coverage problem. We provide efficient distributed algorithms to solve it. In addition, we justify the correctness of using the Delaunay triangulation to solve the best coverage problem. Moreover, we show that the search space of the best coverage problem can be confined to the relative neighborhood graph, which can be constructed locally. It automatically gives an efficient distributed algorithm for the best coverage problem. Some extensions of the best coverage are discussed.

The rest of the paper is organized as follows: In Section 2, we define terms and notations used in presenting our algorithms. We also briefly review the algorithms by Meguerdichian et al. [1] and outline some discrepancies in their algorithms. In Section 3, we present the first localized algorithm that solves the best coverage problem efficiently. We also discuss several extensions of the best-coverage problem. Specifically, we consider how to find an optimum best-coverage-path that conserves energy and how to find an optimum best-coverage-path with small traveling distance. Both the correctness of our algorithm and the correctness of the algorithm by Meguerdichian et al. are justified in Section 4. We conclude our paper and discuss possible future research directions in Section 5.

2 PRELIMINARIES

2.1 Problem Formulation

We assume that the wireless sensor nodes are given as a set of n points S distributed inside a two-dimensional domain Ω . For simplicity, we assume that the domain Ω is given as a planar-straight-line graph (PSLG), which is a collection of line segments and points in the plane, closed under intersection. Let B be the set of points that define the domain boundary. For simplicity, we assume that the convex hull CH(S) of the set of sensors S is contained inside the domain Ω . We also assume that every wireless node has the same maximum transmission range. Then, the set of wireless sensors S defines a unit disk graph UDG(S). We always assume that the graph UDG(S) is connected.

We first give some geometry notations that will be used in the remainder of this section to mathematically formulate the problems considered. Let ||xy|| denote the Euclidean distance of two points x and y.

Definition 1. The distance of a point x to a set of points V, denoted by dist(x, V), is the smallest distance of x to all points of V. In other words,

$$dist(x, V) = \min_{y \in V} \|xy\|.$$

Notice that the point set V may be infinite. For example, V could be all points lying on a segment uv. We use dist(x,uv) to denote the smallest distance from x to all points on the segment uv.

Given two point sets U and V, the breach distance dist(U,V) is defined as $\min_{x\in U} dist(x,V)$. In other words, $dist(U,V) = \min_{x\in U,y\in V} \|xy\|$. Usually, the breach distance is called just distance in the literature.

Definition 2. The coverage-distance of a point set U by another point set V, denoted by cover(U, V), is the maximum distance of every point $x \in U$ to V. That is,

$$cover(U, V) = \max_{x \in U} dist(x, V).$$

Notice that, the breach distance dist(U,V) is symmetric, i.e., dist(U,V) = dist(V,U), while the coverage distance cover(U,V) is not symmetric. Here, both point sets U and V can be infinite. For example, U can be a path connecting two points s and t and V all sensor nodes. Given a path $\Pi(s,t)$ inside Ω connecting s and t, the coverage-distance $\max_{x\in\Pi(s,t)}dist(x,S)$ of the path $\Pi(s,t)$ specifies how well the path is protected by the sensors, while, on the reverse side, the breach distance $\min_{x\in\Pi(s,t)}dist(x,S)$ specifies how far the path is from all sensors. Thus, for wireless sensor networks, the coverage problem has two folds: the best coverage and the worst coverage, which are defined as follows:

Definition 3. A path $\Pi(s,t)$ that achieves the minimum coverage-distance $cover(\Pi(s,t),S)$ is called a best-coverage-path. The minimum coverage-distance $cover(\Pi(s,t),S)$ of all paths connecting s and t is called the best-coverage-distance or the support-distance.

Thus, given a set of sensors S inside a two-dimensional domain Ω , a starting point $s \in \Omega$, and an ending point $t \in \Omega$, we find a path $\Pi(s,t)$ inside Ω to connect s and t such that the coverage distance $cover(\Pi(s,t),S) = \max_{x \in \Pi(s,t)} dist(x,S)$ is minimized. In other words, we try to find a path connecting s and t such that every point x of the path is covered by some sensor nodes with small distance.

This problem has several interesting applications. For example, consider a war-field denoted by a two-dimensional domain Ω . Assume that a postman soldier wants to travel from position s to position t in Ω . There are some randomly distributed protection soldiers, denoted by a set of points s, which will protect the postman soldier. Then, it is always desirable to find a path in s0 such that the maximum distance of the postman soldier from the protection soldiers is minimized when the soldier travels from s1 to s2.

There are several variations for the best coverage problem. Notice that, as shown later, there are many paths that achieve the *best-coverage-distance*. As energy conservation is a critical issue in wireless networks, we wish to find a path that consumes the least energy possible while still achieving the best-coverage-distance. The other variation is to find a path with the minimum total traveling distance among all optimum paths with the best-coverage-distance. This is justified by the above postman soldier example.

Definition 4. A path $\Pi(s,t)$ that achieves the maximum breach-distance $dist(\Pi(s,t),S)$ is called a worst-coverage-path. The maximum breach-distance $dist(\Pi(s,t),S)$ of all paths that connecting s and t is called the worst-coverage-distance or the breach-distance.

This problem also has several interesting applications. Again consider the same postman soldier problem. Here, we assume that there is a set of mines, denoted by a

two-dimensional point set S, randomly distributed in the domain Ω . Then, the postman soldier wants to travel from a position s to a position t in Ω such that the path walked is far from any mine to minimize the risk.

Meguerdichian et al. [1] presented a centralized method using the Voronoi diagram to solve the worst coverage problem. Notice, for the best coverage problem, we will show that the search space could be refined to the relative neighborhood graph. Thus, an efficient localized algorithm is almost straightforward. However, for the worst coverage problem, currently, no efficient distributed algorithm is known except the adaption of the Voronoi Diagram. We leave it as possible future work to design such an efficient algorithm.

Sensing devices generally have widely different theoretical and physical characteristics. Interestingly, in most sensing device models, the sensing ability diminishes as distance increases. Let $\mathcal{D}(s,p)$ be the sensing ability of sensor s at point p. When point p is out of the sensing range of the sensor s, i.e., $\|sp\| > 1$, then $\mathcal{D}(s,p) = 0$. Notice that the sensing range is normalized to one unit here. In [3], they assumed that $\mathcal{D}(s,p) = \frac{\lambda}{\|sp\|^\kappa}$ for sensor-technology dependent parameters λ and κ . We adopt the following sensing model:

- 1. The sensing ability of every sensor device is *uniform*, i.e., $\mathcal{D}(s_i, u) = \mathcal{D}(s_i, v)$ if $||s_i u|| = ||s_i v||$.
- 2. The sensing ability satisfies a monotone property: $\mathcal{D}(s,u) > \mathcal{D}(s,v)$ if ||su|| < ||sv||.

Given a point p, its closest-sensor observability $I_c(p)$ is defined as $\mathcal{D}(s_p,p)$, where s_p is the closest sensor to point p. In other words, we define

$$I_c(p) = \max_{s_p \in S} \mathcal{D}(s_p, p).$$

Then, given a path $\Pi(s,t)$ connecting points s and t, its closest-sensor observability is defined as

$$I_c(\Pi(s,t)) = \min_{p \in \Pi(s,t)} I_c(p).$$

In [3], Meguerdichian et al. also studied the so-called all field observability. Define the all-sensor observability of point p, denoted by $I_a(p)$, as follows:

$$I_a(p) = \sum_{s_i \in S} \mathcal{D}(s_i, p).$$

Similarly, we define the all-sensor observability as

$$I_a(\Pi(s,t)) = \min_{p \in \Pi(s,t)} I_a(p).$$

However, we are not aware of applications that specifically need the all-sensor observability.

We concentrate on the closest-sensor observability. In other words, we try to find a path connecting s and t such that all points on the path are well-observed by some sensors. It is easy to show the correctness of the following lemma from the definitions of the best-coverage-path and the closest-sensor observability.

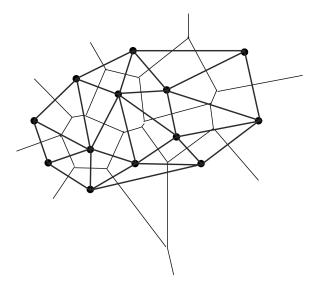


Fig. 1. The Voronoi Diagram and the Delaunay triangulation of a set of two-dimensional points. The Delaunay triangulation is represented by thicker lines.

Lemma 1. The best-coverage-path also achieves the maximum closest-sensor observability.

Consequently, in the rest of the paper, we must only study how to find the best-coverage-path, which also achieves the maximum closest-sensor observability.

2.2 Geometry Notations

Delaunay triangulation and Voronoi diagram [4], [5], [6] are widely used in many areas. We begin with definitions of the Voronoi diagram and the Delaunay triangulation. We assume that all wireless nodes are given as a set S of nvertices in a two-dimensional space. Each node has some computational power. We also assume that there are no four vertices of S that are cocircular. A triangulation of S is a Delaunay triangulation, denoted by Del(S), if the circumcircle of each of its triangles does not contain any other vertices of S in its interior. A triangle is called the Delaunay triangle if its circumcircle is empty of vertices of S. The *Voronoi region*, denoted by Vor(p), of a vertex p in S is a collection of two-dimensional points such that every point is closer to p than to any other vertex of S. The Voronoi diagram for S is the union of all Voronoi regions Vor(p), where $p \in S$. The Delaunay triangulation Del(S) is also the dual of the Voronoi diagram: Two vertices p and q are connected in Del(S) if and only if Vor(p) and Vor(q) share a common boundary. The shared boundary of two Voronoi regions Vor(p) and Vor(q) is on the perpendicular bisector line of segment pq. The boundary segment of a Voronoi region is called the Voronoi edge. The intersection point of two Voronoi edge is called the Voronoi vertex. When there are no four points of S that are cocircular, then every Voronoi vertex has only exactly three Voronoi edges incident on it. The Voronoi vertex is the circumcenter of some Delaunay triangle. Fig. 1 gives an example of the Voronoi Diagram and the Delaunay triangulation of a set of two-dimensional points.

Notice that, generally, we cannot construct the Delaunay triangulation or the Voronoi diagram efficiently in a

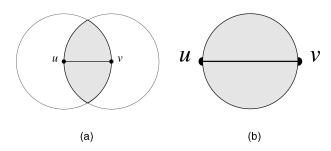


Fig. 2. The definitions of RNG and GG on point set. Left: The shaded area is the lune defined by uv, which is empty for RNG. Right: The diametric circle using uv is empty of nodes inside for GG.

distributed way. For example, the radius of circumcircle of three nodes u, v, and w could be as large as ∞ . To decide whether $\triangle uvw$ is a triangle in the Delaunay triangulation, we have to check if its circumcircle is empty of other nodes inside, which implies that we are almost sure to have to check if any given node is inside the circumcircle of $\triangle uvw$. It is not appropriate, thus, to require the construction of the Delaunay triangulation in the wireless communication environment because of the possible massive communications it requires. Therefore, Li [7] studied a subset of the Delaunay triangulation. Let UDel(S) be the graph by removing all edges of Del(S) that are longer than one unit, i.e., $UDel(S) = Del(S) \cap UDG(S)$. Call UDel(S) the unit Delaunay triangulation. Li et al. [7], [8] provided an efficient localized algorithm that constructs a planar graph, called localized Delaunay triangulation PLDe(S), which contains UDel(S) as a subgraph. Thus, the constructed graph can be used by almost all algorithms that require use of the structure UDel(S) or even Del(S). We review how to construct the localized Delaunay triangulation PLDel(S)

Various proximity subgraphs of the unit disk graph were studied [9], [10]. For convenience, let disk(u, v) be the closed disk with diameter uv; let disk(u, v, w) be the circumcircle defined by the triangle $\triangle uvw$; let B(u,r) be the circle centered at u with radius r. Call the interior of the intersection $B(u, ||uv||) \cap B(v, ||uv||)$ the *lune*, denoted by lune(u, v), defined by two points u and v. The constrained relative neighborhood graph RNG(V) over a point set V has an edge (u, v) if $||uv|| \le 1$ and the lune(u, v) does not contain any point from V in the interior. Toussaint and Jaromczyk [11], [12] gave the first definition of the relative neighborhood graph to study the pattern recognition. The constrained Gabriel graph of a point set V, denoted by GG(V), consists of all edges uv such that $||uv|| \le 1$ and the disk(u, v) does not contain any node from V. Gabriel and Sokal [13] defined the Gabriel graph for the geographic variation analysis. Obviously, the relative neighborhood graph is always a subgraph of the Gabriel graph. See Fig. 2 for an illustration of their definitions.

It is well-known that Delaunay triangulation, Voronoi Diagram, Gabriel graph, and the relative neighborhood graph in two dimensions can be constructed in $O(n\log n)$ time. See [6] for efficient construction of the Delaunay triangulation and the Voronoi Diagram. Since relative neighborhood graph is a subgraph of the Delaunay triangulation, a simple method with $O(n^2)$ time complexity

is to check whether the lune of each edge in the Delaunay triangulation is empty. If it is empty, then we add that edge to RNG. Supowit [14] gave the first $O(n\log n)$ time-complexity algorithm to construct the relative neighborhood graph in two dimensions using the l_2 metric, which eliminates edges from the Delaunay triangulation in $O(n\log n)$ time. Several methods [15], [16] were then proposed for constructing RNG efficiently. The construction of the Gabriel graph is a tad easier; see [17]. The algorithm by Matula and Sokal [17] is based on the observation that the Gabriel graph only contains those edges in the Delaunay triangulation that do not intersect their Voronoi edges.

Fig. 3 illustrates four different topologies that could be used to solve the best coverage problem. All graphs are planar. The relative neighborhood graph, the Gabriel graph, and the localized Delaunay triangulation can be constructed efficiently in a localized manner with communication cost $O(n\log n)$ bits. However, the Delaunay triangulation can only be constructed efficiently in a centralized manner.

2.3 Prior Arts

Wireless sensor networks have been used practically in our life for many years. Although many researchers have mentioned the coverage notion in wireless sensor networks, it seems that Meguerdichian et al. [1] were among the first several researchers to identify the importance of using Delaunay triangulation and Voronoi diagram in sensor network coverage. A related problem is the so-called *art gallery problem* [18], in which one must determine the number of observers necessary to cover an art gallery room such that every point of the room is watched by at least one observer. A sensor network was also used to detect the global ocean color by assembling and merging data from satellites at different orbits [19].

Notice that the coverage problem we study here is different from the coverage problem studied in cellular network. Traditionally, in cellular networks, coverage studies the maintainence of connectivity and, thus, continuouity of network service. In those scenarios, we often have to find the optimum number of base stations required to achieve some system objectives; see [20] for more details. In [21], Hall studied how many wireless nodes with fixed coverage radius r are needed so that every point of a unit square region is covered by some wireless node with high probability. If the connectivity coverage is of concern, then we need to find how many wireless nodes are needed in a unit area square such that the resulting UDG is connected with high probability. Gupta and Kumar [22] studied the dual of this problem: If the number of nodes is fixed, then what is the smallest r such that the resulting UDG is connected with high probability.

In [1], Meguerdichian et al. developed centralized algorithms to solve the best coverage problem using the Delaunay triangulation. Notice that the Delaunay triangulation can be constructed in $O(n\log n)$ time in a centralized manner if the geometrical information of all sensors are available. Thus, their algorithm has the best possible time complexity among centralized algorithms. However, no justification as to why the search space can be confined to the Delaunay triangulation for the best coverage problem was provided. Later, we provide a formal proof of the

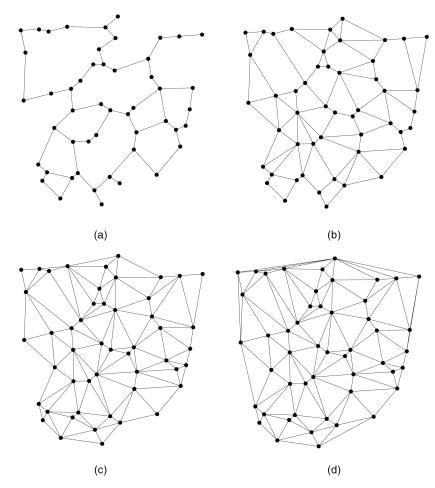


Fig. 3. Various topologies for best-coverage. Except for Delaunay triangulation, all topologies can be constructed locally. (a) RNG, (b) GG, (c) LDEL, (d) DEL.

correctness of using Delaunay triangulation in Section 4. Additionally, they connect the starting point s to its closest sensor node u_s and connect the ending point t to its closest sensor node u_t . This is based on intuition [1]. We formally prove that there is an optimum best-coverage-path with this property if the unit disk graph UDG(S) is connected.

To find an optimum best-coverage-path, they assign each Delaunay edge a weight equal to its Euclidean distance and then apply some graph algorithms on it to find the path with the min max weight. Remember that we want to find a path such that the maximum distance of all points of this path to its closest sensor node is minimized. Thus, we assign the weight of an edge uv as $\max_{x \in uv} dist(x, S)$ instead, which is at most $\frac{1}{2}||uv||$. Surprisingly, their weight assignment method also leads to a correct solution. Notice, intuitively, it is insufficient to just consider the midpoint of a Delaunay edge uv to compute its weight $\max_{x \in uv} dist(x, S)$. This is because it is possible that there is some other sensor node w that lies inside dist(u, v). See Fig. 4. The weight of the Delaunay edge uv is less than $\frac{1}{2}||uv||$. We later show that the search space can be confined to a much smaller graph, namely, the relative neighborhood graph. Moreover, the weight of each edge uv in that graph is guaranteed to be exactly $\frac{1}{2}||uv||$.

Our later analysis shows that there is always an optimum best-coverage-path that only uses the edges in the relative neighborhood graph. In other words, we can

still find an optimum best-coverage-path without using the edges of the Delaunay triangulation that are not in the relative neighborhood graph. We denote such edges by Del-RNG. Consequently, although the weight assignment of the edges of Del-RNG in [1] is not exactly correct, the computed min max path is still an optimum path. Notice, by definition, an edge uv of RNG has coverage-distance exactly equal to $\frac{1}{2}||uv||$.

2.4 Growing Disks

Assume that every sensor node originally has a disk centered at it with radius 0 and every disk starts growing with the same speed. See Fig. 5. Let D(S,r) be the region covered by all disks centered at points of S with radius r. Let $\overline{D(S,r)}$ be the complementary region of D(S,r) in domain Ω . Then, the best coverage problem asks what is the

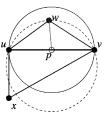


Fig. 4. The weight of a Delaunay edge uv is less than $\frac{1}{2}||uv||$.

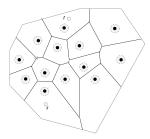


Fig. 5. Each sensor node has a disk specifying the region covered by it. All disks have the same radius and grow with the same speed.

smallest radius value r such that there is a path, inside the region D(S,r), connecting points s and t. On the other hand, the worst coverage problem asks what is the largest radius value r such that there is a path, inside the region $\overline{D(S,r)}$, connecting points s and t.

3 THE BEST COVERAGE PROBLEM

3.1 Algorithm

We first give an efficient distributed algorithm that solves the best coverage problem efficiently. Here, assume that we are given a set of sensors S, a starting point s, and an ending point t in a two-dimensional domain Ω such that the unit disk graph UDG(S) is connected and the convex hull CH(S) of S is contained inside Ω .

Algorithm 1: FindBestCoverage (S, Ω, s, t)

- 1. Find the closest sensor node of the starting point s if s itself is not a sensor node. Assume u_s is the closest sensor node. Similarly, find the closest sensor node u_t of the ending point t.
- 2. Each sensor node u locally constructs all edges uv of the relative neighborhood graph RNG(S), where v is also a sensor node. This can be constructed as follows: Each node u broadcasts its location information and listens to the broadcasting by its neighbors. Thus, after this step, we assume that each node u has the location information of $N_1(u)$. Node u adds an edge uv if and only if the lune(u, v) does not contain any nodes from $N_1(u)$ inside.
- 3. Assign each constructed edge uv weight $\frac{1}{2}||uv||$.
- 4. Run a distributed *shortest path* algorithm to compute the *shortest path* connecting u_s and u_t . Here, the *weight* of a path is the maximum weight of all of its edges. A path is the shortest path if it has the minimum weight among all paths connecting u_s and u_t . The Bellman-Ford algorithm [23] can be modified to solve this shortest path problem.
- 5. Let $\Pi(u_s, u_t)$ be a computed path and $\|\Pi(u_s, u_t)\|$ be the weight of the path. Then, the path concatenating the edge su_s , path $\Pi(u_s, u_t)$, and the edge u_tt is an optimum best-coverage-path. The best-coverage-distance is $\max(\|su_s\|, \|\Pi(u_s, u_t)\|, \|u_tt\|)$. Here, $\|su_s\|$ and $\|u_tt\|$ are the Euclidean distance between points.

3.2 The Time and Communication Complexity

We can also implement the above algorithm in a centralized manner: construct the relative neighborhood graph RNG(S) and then apply the Bellman-Ford algorithm [23]

to find the *shortest path* between nodes u_s and u_t . The time complexity of this centralized algorithm is $O(n \log n)$: The first step costs O(n) time; we can construct the relative neighborhood graph in $O(n \log n)$ time; and we can compute the shortest path connecting two vertices in a planar graph in time $O(n \log n)$. This centralized approach has the same complexity as that given in [1], but it has an advantage of being run efficiently in a distributed manner.

For wireless sensor networks, however, it is impractical to collect the location information of all sensors due to the massive communication it requires. Thus, a distributed algorithm is a must. Notice that the relative neighborhood graph of all sensors S can be constructed efficiently by using a localized approach. It can be constructed in $O(N_1(u)\log N_1(u))$ time using the approach in [14] by Supowit or in time $O(N_1(u)^2)$ if simply checking each edge incident on u. The communication cost is also small as compared to collecting the locations of all sensor nodes. The communication cost of constructing the graph RNG(S) using a distributed manner is $O(n\log n)$ bits. We assume that the identity of each wireless node can be represented by $O(\log n)$ bits and the geometry location information can be represented by O(1) bits.

3.3 Extensions

In addition, we consider some extensions of the best coverage problem and present efficient distributed algorithms to solve them. Notice that the coverage-distance of two points s and t depends on their distances to the closest sensors. If we want to improve the coverage-distance of all pairs of points in the domain by adding more sensors, these new sensors should be placed at the circumcenters of Delaunay triangles that have the largest circumradius.

3.3.1 Energy Conservation

As energy conservation is critical, the first extension is to find a path with the best-coverage-distance while the total energy consumed by this path is minimized among all optimum best-coverage-paths. We assume that the energy needed to support a link uv is proportional to $\|uv\|^{\alpha}$, where α is a real constant between 2 and 5. In the best-coverage problem, finding areas of high observability from sensors and identifying the best support and guidance regions are of primary concern [1]. For example, in a sensor network for detecting fire, it is not only required that the sensor network observe a given region, it is also necessary that the sensor that detects the fire can report the fire to a center station efficiently. We need to find a reporting path that consumes less energy.

Algorithm 2: EnergyConsrvngBestCoverage (S, Ω, s, t)

- 1. Run a distributed *shortest path* algorithm to compute the *coverage distance* of the best-coverage-path connecting u_s and u_t . Let β be the best coverage distance.
- 2. Construct the Gabriel graph GG(S) and prune out all edges of the Gabriel graph GG(S) with weight larger than β and call the remaining graph the residue graph G.

- 3. Assign each edge uv of the residue graph G the weight equal to $||uv||^{\alpha}$, where α is the propagation constant depending on the transmission environment.
- 4. Run a distributed *shortest path* algorithm to compute the *shortest path* connecting u_s and u_t . Here, the *weight* of a path is the total weight of all of its edges. A path is the shortest path if it has the minimum weight among all paths connecting u_s and u_t .
- 5. Let $\Pi(u_s, u_t)$ be a computed path and $\|\Pi(u_s, u_t)\|$ be the weight of the path. The path concatenating the edge su_s , path $\Pi(u_s, u_t)$, and the edge u_tt is an optimum best-coverage-path with the minimum energy consumption. The best-coverage-distance is $\max(\|su_s\|, \beta, \|u_tt\|)$. Here, $\|su_s\|$ and $\|u_tt\|$ are the Euclidean distance between points.

The correctness of the algorithm is based on the following observation: Consider an edge uv of the best-coverage-path that consumes the minimum energy among all best-coverage-paths. If there is a sensor node w inside disk(u,v), then $\|wu\| \leq \|uv\|$ and $\|wv\| \leq \|uv\|$. It is obvious that the path uwv is in the residue graph G. Thus, the path by substituting edge uv with edges uw and uv is still a best-coverage-path and consumes less energy, which is a contradiction. Consequently, edge uv must be a Gabriel edge.

The time complexity of the above algorithm is $O(n\log n)$ if it is implemented using a centralized manner. The total communication cost by all wireless nodes of the above algorithm is $O(n\log n)$ bits if it is implemented in a distributed manner. Here, we assume that we use a synchronized distributed algorithm to construct the shortest path between two given wireless nodes.

3.3.2 Travel Distance

The second extension is to find a path with the best-coverage-distance with the total length of the edges of this path of not more than 5/2 times the shortest path among all optimum best-coverage-paths. It is well-known that the relative neighborhood graph and the Gabriel graph are not spanners [24], [10]. Although Delaunay triangulation is a spanner [25], [26], we know that it cannot always be constructed efficiently in a distributed manner. Thus, we have to use some other geometry structure that is a spanner and can be constructed efficiently. Recently, Li et al. [8] proposed such a geometry structure, namely, *local Delaunay triangulation*, and gave an efficient distributed algorithm to construct it.

Triangle $\triangle uvw$ is called a k-localized Delaunay triangle if the interior of the circumcircle of $\triangle uvw$, denoted by disk(u,v,w) hereafter, does not contain any vertex of V that is a k-neighbor of u,v, or w and all edges of the triangle $\triangle uvw$ have length no more than one unit. The k-localized Delaunay graph over a vertex set V, denoted by $LDel^{(k)}(V)$, has exactly all Gabriel edges and edges of all k-localized Delaunay triangles. We then review the algorithm proposed in [8].

Algorithm 3: Localized Unit Delaunay Triangulation

1. Each wireless node *u* broadcasts its identity and location and listens to the messages from other nodes.

- 2. Assume that every wireless node u gathers the location information of $N_1(u)$. Node u computes the Delaunay triangulation $Del(N_1(u))$ of its 1-neighbors $N_1(u)$, including u itself.
- 3. Node u finds all Gabriel edges uv and marks them as Gabriel edges. Notice that here $||uv|| \le 1$.
- 4. Node u finds all triangles $\triangle uvw$ such that all three edges of $\triangle uvw$ have length at most one unit. If angle $\triangle uvv \ge \frac{\pi}{3}$, node u broadcasts a proposal to form a 1-localized Delaunay triangle $\triangle uvw$ in $LDel^{(1)}(S)$ and listens to the messages from other nodes.
- 5. Node v accepts the proposal of constructing $\triangle uvw$ if $\triangle uvw$ belongs to the Delaunay triangulation $Del(N_1(v))$; otherwise, it rejects the proposal. Node w does similarly.
- 6. Node u accepts the triangle $\triangle uvw$ if both nodes v and w accept the proposal. Nodes v and w do similarly.

It is shown in [8] that the graph constructed by the above approach has a linear number of links but not necessarily a planar graph. They also gave an efficient method to make this graph planar and denoted the final planarized graph by PLDel(S). They proved that PLDel(S) contains UDel(S) as a subgraph. Thus, PLDel(S) is a planar t-spanner of UDG(S).

Algorithm 4: Planarize $LDel^{(1)}(S)$

- 1. Each wireless node u broadcasts the Gabriel edges incident on u and the triangles $\triangle uvw$ of $LDel^{(1)}(S)$ and listens to the messages from other nodes.
- 2. Assume node u gathered the Gabriel edge and 1-local Delaunay triangles information of all nodes from $N_1(u)$. For two intersected triangles $\triangle uvw$ and $\triangle xyz$ known by u, node u removes the triangle $\triangle uvw$ if its circumcircle contains a node from $\{x,y,z\}$.
- 3. Each wireless node u broadcasts all remaining triangles incident on u and listens to the broadcasting by other nodes.
- 4. Node u keeps triangle $\triangle uvw$ if both v and w have triangle $\triangle uvw$ remaining.

The above method constructs the local Delaunay triangulation LDel(S) using optimum O(n) communications. Here, the communication unit is $O(\log n)$ bits, which is the number of bits representing a node ID. They also show that the number of edges in PLDel(S) is O(n) by proving that PLDel(S) is indeed a planar graph. We then propose our algorithm that finds a path with the best-coverage-distance and the length of this path is not more than 5/2 times the shortest path among all optimum best-coverage-paths.

Algorithm 5: SmallTravellingBestCoverage(S, Ω, s, t)

- 1. Run a distributed *shortest path* algorithm to compute the *coverage distance* of the best-coverage-path connecting u_s and u_t . Let β be the best coverage distance.
- 2. Construct the local Delaunay triangulation. Prune out all edges of the local Delaunay triangulation PLDel(S) with weight larger than β and call the remaining graph the residue graph G.

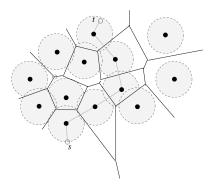


Fig. 6. There is a path inside the region covered by all disks that connects the source point s and the destination point t.

- 3. Assign each edge uv of the residue graph G the weight equal to ||uv||.
- 4. Run a distributed *shortest path* algorithm to compute the *shortest path* connecting u_s and u_t. Here, the weight of a path is the total weight of all of its edges. A path is the shortest path if it has the minimum weight among all paths connecting u_s and u_t.
- 5. Let $\Pi(u_s,u_t)$ be a computed path and $\|\Pi(u_s,u_t)\|$ be the length of the path. The path concatenating the edge su_s , path $\Pi(u_s,u_t)$, and the edge u_tt is an optimum best-coverage-path with small traveling distance. The best-coverage-distance is $\max(\|su_s\|,\beta,\|u_tt\|)$. Here, $\|su_s\|$ and $\|u_tt\|$ are the Euclidean distance between points.

Hence, the communication complexity of the above algorithm is $O(n\log n)$. The correctness of the algorithm is based on the following observation. Consider an edge uv of the best-coverage-path that has the minimum total edge lengths among all best-coverage-paths. It is proven in [7] that, if edge uv is not in the localized Delaunay triangulation PLDel(S), then there exists a path $\Pi(u,v)$ in PLDel(S) such that all edges of $\Pi(u,v)$ are shorter than uv and the total length of all edges of $\Pi(u,v)$ is no more than $\frac{4\sqrt{3}\pi}{9}\|uv\|$. It is obvious that the path $\Pi(u,v)$ is in the residue graph G. Consequently, the shortest path in the residue graph G has length no more than $\frac{4\sqrt{3}\pi}{9}$ (which is less than 5/2) factor of the length of the shortest best-coverage-path in the unit disk graph UDG(S).

Here, we have a trade off between the quality of performance and the time-complexity. If the graph UDG(S) is used, we get the shortest best-coverage-path, but the communication complexity of the algorithm is $O(m\log n)$, where m is the number of edges in UDG(S), which could be as large as $O(n^2)$. On the other hand, our algorithm approximates the shortest best-coverage-path with total communication cost $O(n\log n)$.

4 ALGORITHM CORRECTNESS

This section is devoted to studying the correctness of Algorithm 1. Given two points s and t, let $b_{s,t}$ be the smallest radius r such that points s and t are connected inside the region D(S,r). Let $D(s_{i_1},r), D(s_{i_2},r), \cdots, D(s_{i_k},r)$ be the sequence of disks centered at sensor nodes traveled by a path connecting s and t. Then, obviously, the following

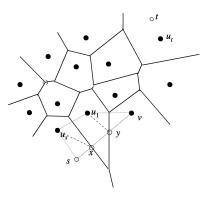


Fig. 7. Connect the starting point s to its closest sensor node u_s .

path, starting from s, then using the path $s_{i_1}s_{i_2}\cdots s_{i_k}$, and finally ending at t has the same optimum best-coverage-distance (i.e., the radius r) as any optimum best-coverage-path. See Fig. 6 for an illustration. This implies the following lemma.

Lemma 2. There is an optimum best-coverage-path that uses only the following edges: the edges of the unit disk graph UDG(S), the edges by connecting s to every sensor node, and the edges by connecting t to every sensor node.

We show that it is sufficient to consider only the edges su_s and u_tt , where u_s and u_t are the closest sensor nodes to s and t, respectively. Notice that Meguerdichian et al. [1] had already applied this approach. We just give a formal proof here.

Lemma 3. There is an optimum best-coverage-path that connects s to its closest sensor node u_s and connects t to its closest sensor node u_t .

Proof. Consider an optimum path that does not connect s to its closest sensor node u_s . Assume that s is connected to a node v. We concentrate on the edge sv. We construct an alternative subpath connecting s and v using the edge su_s . Without loss of generality, let $u_0 = u_s, u_1, u_2, \cdots, u_{m-1}, u_m = v$ be the vertices corresponding to the sequence of Voronoi regions traversed by walking from s to v along the segment sv. See Fig. 7. If a Voronoi edge or a Voronoi vertex happens to lie on the segment sv, then choose the Voronoi region lying above sv. Assume that line sv is the x-axis. The sequence of vertices u_i , $0 \le i \le m$, defines a path from u_s to v. In general, we refer to the path constructed this way between some nodes u_s and v as the $direct\ DT\ path$ from u_s to v, denoted by $DT(u_s, v)$, which is also used by [25].

Then, we show that the path, denoted by DT(s,v), consisting of edge su_s and the direct DT path $DT(u_s,v)$ from u_s to v is not worse than the edge sv in terms the coverage-distance. Fig. 8 illustrates the proof that follows. Let x_i denote the point on the x-axis that also lies on the boundary between the Voronoi regions $Vor(u_i)$ and $Vor(u_{i+1})$ for $i=0,1,\cdots,m-1$. The definition of the Voronoi diagram immediately gives that the circle centered at x_i passing through the vertices u_i and u_{i+1} contains no points of S in its interior. We denote such a circle as C_i , i.e., $C_i = disk(x_i, \|x_iu_i\|)$. For each point x_i on the subpath $\Pi(s,v)$, its coverage-distance is exactly $\|x_iu_i\|$. Consequently, the coverage-distance of

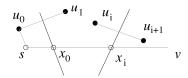


Fig. 8. Proof that point s is connected to its closest sensor node u_s .

the edge sv is at least (by considering only the point s and all points x_i , $0 \le i < m$)

$$\max\bigg(\|su_0\|,\max_{0\leq i< m}(\|x_iu_i\|)\bigg).$$

Notice that the coverage-distance of any edge u_iu_{i+1} , $0 \le i < m$, is at most $\frac{1}{2}||u_iu_{i+1}||$; the coverage distance of the edge su_0 is exactly $||su_0||$. Consequently, the coverage-distance of the subpath DT(s,v) is at most

$$\max \left(\|su_0\|, \max_{0 \le i < m} \left(\frac{1}{2} \|u_i u_{i+1}\| \right) \right).$$

The definition of the Voronoi region immediately implies that $\|x_iu_i\| \geq \frac{1}{2}\|u_iu_{i+1}\|$. Consequently, the coverage-distance of the subpath DT(s,v) is at most as large as the coverage-distance of the edge sv. Substituting the subpath $\Pi(s,v)$ by the subpath DT(s,v) gives an optimum best-coverage-path that connects s to its closest sensor node $u_s=u_0$. Then, the lemma follows. \square

For simplicity, from now on, we will not consider the starting point s and the ending point t. Instead, we must only determine the best-coverage-path connecting a pair of sensor nodes. As shown by Lemma 2, the search can be confined to the paths in the unit disk graph UDG(S). However, the unit disk graph UDG(S) may have too many edges, which, in the worst case, could be as large as $O(n^2)$. We then show that the search space of the best covering problem can be further confined to the Delaunay triangulation Del(S) of the set S of sensors. Notice that the algorithm given in [1] uses this approach without the justification of its correctness. We prove this by the following lemma.

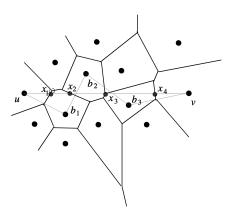


Fig. 9. There is an optimum best-path that uses only the edges of the Delaunay triangulation.

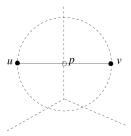


Fig. 10. There is an optimum best-coverage-path that uses only the edges of the Gabriel graph.

Lemma 4. There is an optimum best-coverage-path that uses only the edges of the Delaunay triangulation Del(S).

Proof. Consider any optimum best-coverage-path connecting two sensor nodes. We show that there is another optimum best-coverage-path such that every edge uv in the path is a Delaunay edge. Remember that an edge uv is a Delaunay edge if and only if the Voronoi regions Vor(u) and Vor(v) share some common Voronoi edge. Consider any edge uv of an optimum best-coverage-path. We show that the direct DT path DT(u, v) has a coverage-distance at most of that of uv. The proof is similar to the proof of Lemma 3. Without loss of generality, let $b_0 = u, b_1, b_2, \dots, b_{m-1}, b_m = v$ be the vertices corresponding to the sequence of Voronoi regions traversed by walking from u to v along the segment uv. See Fig. 9. Let x_i denote the point on the x-axis that also lies on the boundary between the Voronoi regions $Vor(b_{i-1})$ and $Vor(b_i)$ for $i = 1, 2, \dots, m$. Then, $||x_i b_i|| \ge \frac{1}{2} ||b_i b_{i+1}||$. Consequently, the coverage-distance of the subpath DT(u,v), which is at most $\max_{1\leq i\leq m}\frac{1}{2}\|b_{i-1}b_i\|$, is at most as large as the coverage-distance of the edge uv, which is at least $\max_{1 \le i \le m} ||x_i b_i||$. Notice that every edge $b_{i-1}b_i$ of the direct DT path DT(u,v) is a Delaunay edge because the Voronoi regions $Vor(u_i)$ and $Vor(u_{i+1})$ are adjacent. Thus, the lemma follows.

The following lemma shows that we can confine our search space to a much smaller graph GG(S), which can be efficiently constructed in a distributed manner.

Lemma 5. There is an optimum best-coverage-path that uses only the edges of the Gabriel graph GG(S).

Proof. Fig. 10 illustrates the proof that follows. Similarly to the proof of Lemma 4, we know that there is an optimum best-coverage-path connecting any two sensor nodes such that every edge uv of the path only intersects the Voronoi edge shared by Vor(u) and Vor(v). Let p be the midpoint of the segment uv. Then, the circle centered at p with radius $\frac{1}{2}||uv||$ is empty. It implies that the edge uv is an Gabriel edge. The lemma then follows.

Actually, we can further confine our search space based on the following lemma.

Lemma 6. There is an optimum best-coverage-path that uses only the edges of the relative neighborhood graph RNG(S).

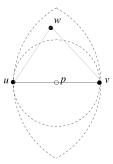


Fig. 11. There is an optimum best-coverage-path that uses only the edges of the relative neighborhood graph.

Proof. Fig. 11 illustrates the proof that follows. Consider an optimum best-coverage-path using edges of the Gabriel graph GG(S). Consider any edge uv of this path. Assume that the lune(u, v) contains a sensor w from S in the interior. Then, node w can not be inside the circle disk(u,v) because uv is a Gabriel edge. Thus, the coverage-distance of the midpoint p of edge uv is exactly $\frac{1}{2}||uv||$. Notice that the coverage-distance of edge uw is at $\operatorname{most}^{1} \frac{1}{2} \|uv\|$ and the coverage-distance of edge wv is at most $\frac{1}{2}||uv||$. Thus, the coverage-distance of the subpath uwv is at most $\max(\frac{1}{2}||uw||, \frac{1}{2}||wv||) \le \frac{1}{2}||uv||$. Consequently, substituting the edge uv by the path uwv will not increase the coverage-distance of the optimum bestcoverage-path. It then follows that there is an optimum best-coverage-path such that it only uses the edges of the relative neighborhood graph RNG(S).

Since there is no sensor node inside the disk using a Gabriel edge uv as diameter, the coverage-distance of the Gabriel edge uv is exactly $\frac{1}{2}||uv||$, which is achieved at the midpoint of the edge uv. For an edge uv of the relative neighborhood graph, the same reasoning holds.

CONCLUSION

We discussed efficient algorithms to find a path with maximum observability under a general assumption of the sensing model. We proved that it is the same as the best coverage problem, which can be solved by an efficient distributed algorithm using the relative neighborhood graph. In addition, we considered some extensions of the best coverage problem: to find a path with the bestcoverage-distance while the total energy consumed by this path is minimized among all optimum best-coverage-paths; to find a path with the best-coverage-distance with the total length of edges of this path is no more than 2.5 times the shortest best-coverage-path. We gave efficient distributed algorithms for both extended problems. We also justified the correctness of the algorithm proposed by Meguerdichian et al. [1] using the Delaunay triangulation to solve the best coverage problem. Moreover, we showed that the search space of the best coverage problem can be confined to the relative neighborhood graph, which can be constructed locally.

1. It is possible that there is some other sensor node inside the circle disk(u, w). Thus, we can only claim that it is at most $\frac{1}{2}||uw||$.

REFERENCES

- [1] S. Meguerdichian, F. Koushanfar, M. Potkonjak, and M. Srivastava "Coverage Problems in Wireless Ad-Hoc Sensor Network," *Proc. IEEE INFOCOM '01*, pp. 1380-1387, 2001.
- S. Capkun, M. Hamdi, and J.P. Hubaux, "GPS-Free Positioning in Mobile Ad-Hoc Networks," Proc. Hawaii Int'l Conf. System Sciences,
- S. Meguerdichian, F. Koushanfar, G. Qu, and M. Potkonjak, "Exposure in Wireless Ad-Hoc Sensor Network," Proc. IEEE MOBICOM '01, pp. 139-150, 2001.
- S. Fortune, "Voronoi Diagrams and Delaunay Triangulations," Computing in Euclidean Geometry, F.K. Hwang and D.-Z. Du, eds., pp. 193-233, Singapore: World Scientific, 1992.
- H. Edelsbrunner, Algorithms in Combinatorial Geometry. Springer-Verlag, 1987.
- F.P. Preparata and M.I. Shamos, Computational Geometry: An Introduction. Springer-Verlag, 1985.
- X.-Y. Li, "Localized Delaunay Triangulation Is as Good as Unit Disk Graph," J. Computer Networks, submitted for publication.
- X.-Y. Li, G. Calinescu, and P.-J. Wan, "Distributed Construction of Planar Spanner and Routing for Ad Hoc Wireless Networks," Proc. 21st Ann. Joint Conf. IEEE Computer and Comm. Socs. (INFOCOM), vol. 3, 2002.
- X.-Y. Li, P.-J. Wan, and Y. Wang, "Power Efficient and Sparse Spanner for Wireless Ad Hoc Networks," Proc. IEEE Int'l Conf.
- Computer Comm. and Networks (ICCCN01), pp. 564-567, 2001. X.-Y. Li, P.-J. Wan, Y. Wang, and O. Frieder, "Sparse Power Efficient Topology for Wireless Networks," Proc. IEEE Hawaii Int'l Conf. System Sciences (HICSS), 2002.
- G.T. Toussaint, "The Relative Neighborhood Graph of a Finite Planar Set," Pattern Recognition, vol. 12, no. 4, pp. 261-268, 1980.
- [12] J.W. Jaromczyk and G.T. Toussaint, "Relative Neighborhood Graphs and Their Relatives," Proc. IEEE, vol. 80, no. 9, pp. 1502-1517, 1992.
- [13] K.R. Gabriel and R.R. Sokal, "A New Statistical Approach to Geographic Variation Analysis," Systematic Zoology, vol. 18, pp. 259-278, 1969.
- [14] K.J. Supowit, "The Relative Neighborhood Graph, with an Application to Minimum Spanning Trees," J. ACM, vol. 30, 1983.
- [15] J.W. Jaromczyk and M. Kowaluk, "Constructing the Relative Neighborhood Graph in Three-Dimensional Euclidean Space," Discrete Applied Math., vol. 31, pp. 181-192, 1991.
- J.W. Jaromczyk, M. Kowaluk, and F. Yao, "An Optimal Algorithm for Constructing β -Skeletons in l_p Metric," *SIAM J. Computing*,
- [17] D.W. Matula and R.R. Sokal, "Properties of Gabriel Graphs Relevant to Geographical Variation Research and the Clustering of Points in the Plane," Geographical Analysis, vol. 12, pp. 205-222,
- M. Marengoni, B.A. Draper, A. Hanson, and R.A. Sitaraman, "System to Place Observers on a Polyhedral Terrain in Polynomial Time," Image and Vision Computing, vol. 18, pp. 773-780, 1996.
- [19] W.W. Gregg, W.E. Esaias, G.C. Feldman, R. Frouin, S.B. Hooker, C.R. McClain, and R.H. Woodward, "Coverage Opportunities for Global Ocean Color in a Multimission Era," IEEE Trans. Geoscience and Remote Sensing, vol. 36, pp. 1620-1627, 1998.
- A. Molina, G.E. Athanasiadou, and A.R. Nix, "The Automatic Location of Base Stations for Optimized Cellular Coverage: A New Combinatorial Approach," Proc. IEEE 49th Vehicular Technology Conf., vol. 1, pp. 606-610, 1999.
- [21] P. Hall, Introduction to the Theory of Coverage Processes. New York: Wiley, 1998.
- P. Gupta and P.R. Kumar, "Critical Power for Asymptotic Connectivity in Wireless Networks," Stochastic Analysis, Control, Optimization and Applications: A Volume in Honor of W.H. Fleming, W.M. McEneaney, G. Yin, and Q. Zhang, eds., 1998.
 [23] T.J. Cormen, C.E. Leiserson, and R.L. Rivest, *Introduction to*
- Algorithms. MIT Press and McGraw-Hill, 1990.
- P. Bose, L. Devroye, W. Evans, and D. Kirkpatrick, "On the Spanning Ratio of Gabriel Graphs and Beta-Skeletons," Proc. Latin Åm. Theoretical Infocomatics (LATIN), 2002.
- [25] D.P. Dobkin, S.J. Friedman, and K.J. Supowit, "Delaunay Graphs Are Almost as Good as Complete Graphs," Discrete Computational Geometry, 1990.
- J.M. Keil and C.A. Gutwin, "Classes of Graphs which Approximate the Complete Euclidean Graph," Discrete Computational Geometry, vol. 7, 1992.



Xiang-Yang Li received the MS (2000) and PhD (2001) degrees in computer science from University of Illinois at Urbana-Champaign. He received the Bachelor's degree in computer science and the Bachelor's degree in business management from Tsinghua University, People's Republic of China, in 1995. He has been an assistant professor of computer science at the Illinois Institute of Technology since 2000. His research interests span computational geome-

try, wireless ad hoc networks, optical networks, and cryptography. He is a member of the ACM and IEEE.



Peng-Jun Wan received the PhD degree in computer science from the University of Minnesota in 1997, the MS degree in operations research and control theory from the Chinese Academy of Science in 1993, and the BS degree in applied mathematics from Qsinghua University in 1990. He has been an assistant professor of computer science at the Illinois Institute of Technology since 1997. His research interests include optical networks and wireless networks.

He is a member of the IEEE.



Ophir Frieder is the IITRI Professor of Computer Science at the Illinois Institute of Technology. His research interests span the general area of distributed information systems. He is a member of the ACM and a fellow of the IEEE.

▷ For more information on this or any computing topic, please visit our Digital Library at http://computer.org/publications/dlib.